

Akpona Okujeni, Sebastian van der Linden, & Patrick Hostert

Background

Motivation


- Maps on different impervious, pervious and vegetation cover types important for urban environmental research.
- Recent/forthcoming Earth observation missions Sentinel-2 and EnMAP create new opportunities for urban mapping.

Objectives

- Sub-pixel fraction mapping of vegetation-impervious-soil (VIS) cover types using real Sentinel-2 images, simulated EnMAP data and Support Vector Regression.
- Validation of maps to reveal potentials and challenges of Sentinel-2 and EnMAP for urban mapping.

Data Analysis

Study area & data



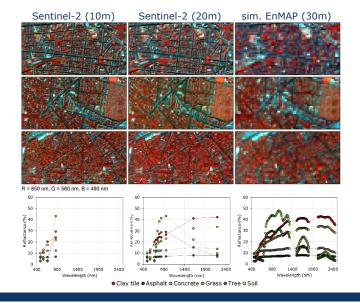
- · Berlin, Germany.
- Subset of the urban-gradient to capture a variety of land cover and land use patterns.

Image	Date	GSD	No. bands
Sentinel-2 (10 m)	2015/08/23	10 m	4 (only 10 m bands)
Sentinel-2 (20 m)	2015/08/23	20 m	9 (10 & 20 m bands)
sim. EnMAP*	2009/08/20	30 m	111

All images processed to Level-2 reflectance products.
*111 band HyMap data spatially simulated to EnMAP characteristics.

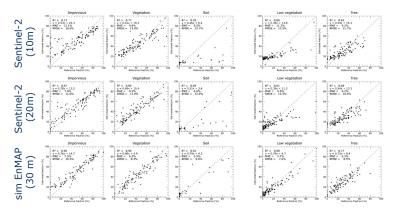
Mapping approach

- · Sub-pixel mapping with Support Vector Regression.
- · Model training with pixel-based reference land cover fractions.
- · Validation based on urban block mean land cover fractions.



Results & Discussion

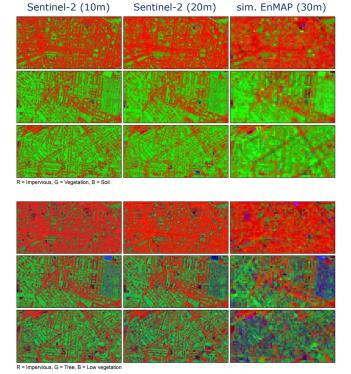
Validation



Findings

- VIS and extended VIS components accurately mapped with Sentinel-2 (20 m, 9 bands) and sim. EnMAP (30 m, 111 bands); Sentinel-2 (10 mm 4 bands) with reduced accuracies.
- Multi-sensor fusion promising to exploit the spatial and spectral advantages of Sentinel-2 and EnMAP.
- Sentinel-2 and EnMAP promising Earth observation missions to be used for urban mapping applications.

VIS & extended VIS fraction maps



Acknowledgements







This research is funded by the Belgian Federal Science Polici (Belspo) as part of the UrbanaFABS project (SR/00/307) within the Research Programme for Earth Observation - Stereo III Findings contribute to the EnMAP Croe Science Team activitie (FKZ 50EE0949) funded by the German Federal Ministry of Economics and Technology (BMW). The authors thank the Luropean Space Agency (ESA) for providing access to the Sentinel-2 data, and K. Segl and C. Rogal from the German Research Centre (GFZ) for the EmMAP simulation.

Download poster



Contact information

Akpona Okujeni akpona.okujeni@geo.hu-berlin.de Phone: +49.30.2093.6894 Geography Department | Geomatics Lab Humboldt-Universität zu Berlin www.hu-geomatics.de https://twitter.com/HumboldtRemSens

